A Sound Future – Parry Sound 2044 Official Plan Update | Policy Directions



May 7, 2024 | 7:00PM



Presentation Overview

- Recap and Status of Project
- Parameters for Required Updates
- Introduction of New Community Structure
- Review of Updated Land Use Designations
- Summary of other Key Updates
- Next Steps and Public Comment Period





Process to Date







Community Engagement and Discussion Paper #1

Three strong themes emerged:

- 1. Importance of the natural environment and natural setting of Parry Sound;
- 2. The challenges and opportunities relating to managing growth and development, and the change that is starting to occur; and,
- 3. Finding a way to balance these to align with the future vision of the Town.
- Process of creating an updated Vision Statement will remain ongoing as we progress through the Official Plan update.





Parameters of the Official Plan Update

- 1. Updates based on major themes/topic areas and concepts that have emerged through engagement efforts;
- 2. Legislative changes;
- 3. Minor updates; and,
- 4. Reorganization to ensure the document is more user-friendly.



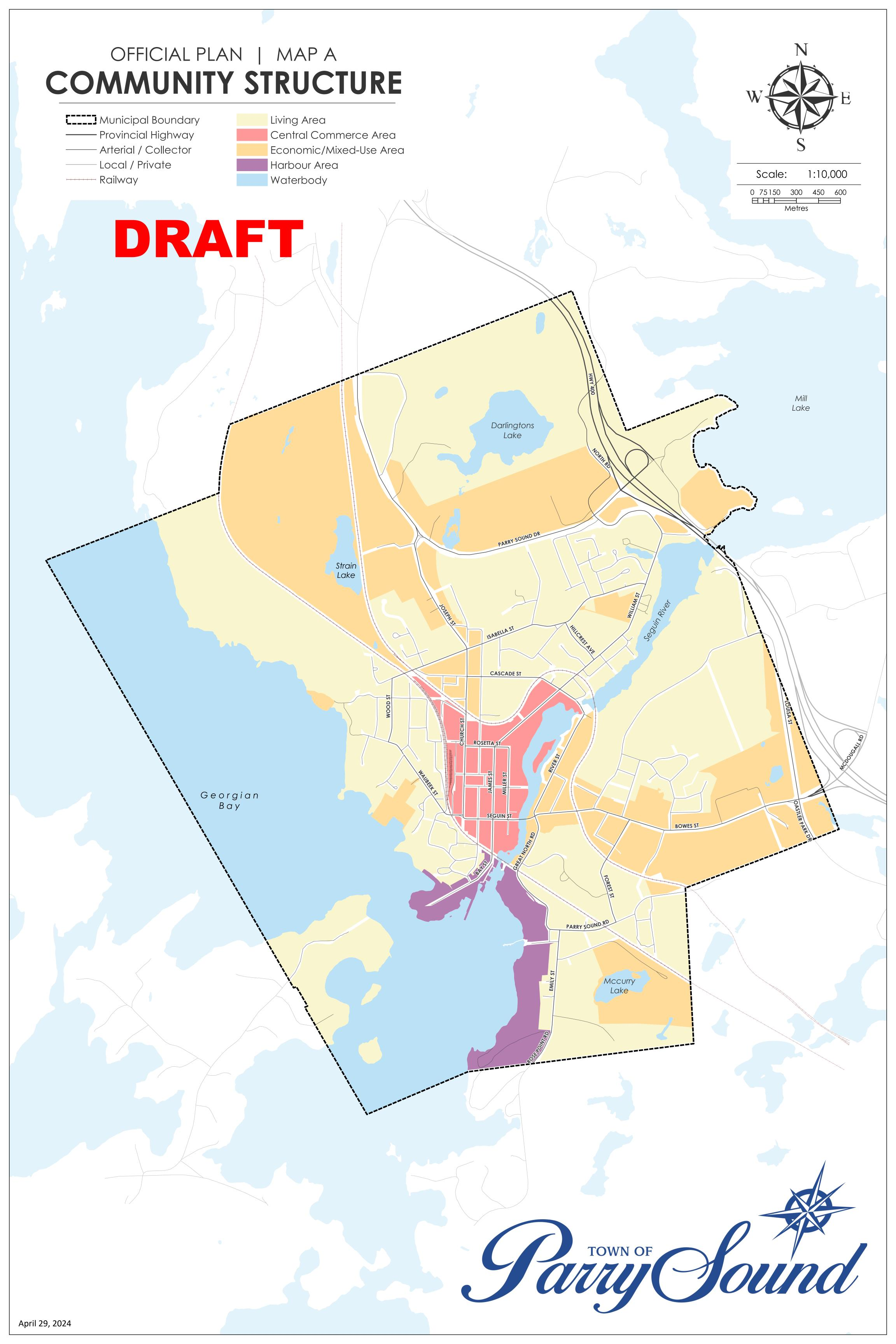




- Need for a new map to show long-term, high-level vision.
 - Where uses and activities will be found and directed.
- Purpose of map is to capture what general uses would be directed where in Town.
- Policies will describe each element/building block and the general growth and development direction for each.

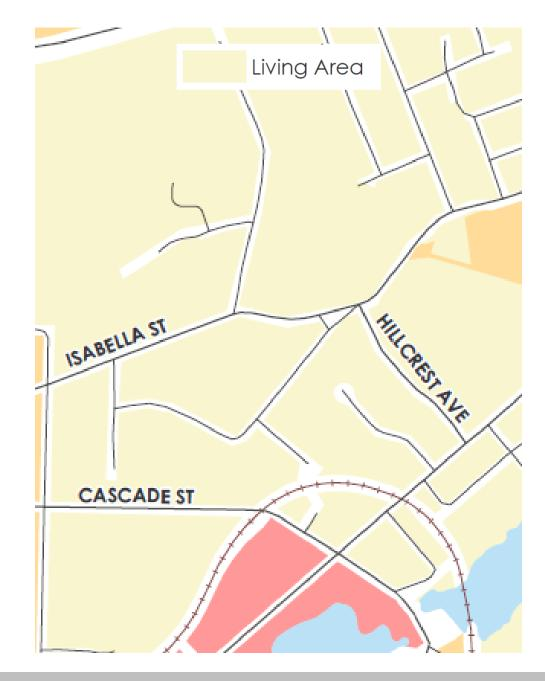






Living Area

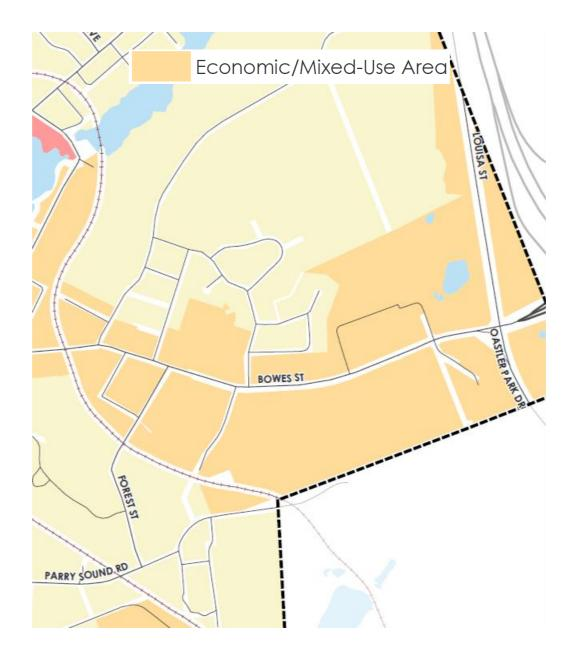
- Residential uses of all types in a variety of building forms:
 - Single detached
 - Townhouses
 - Apartments
- Supportive uses such as:
 - Schools
 - Daycare facilities
 - Parks





Economic/Mixed-Use Area

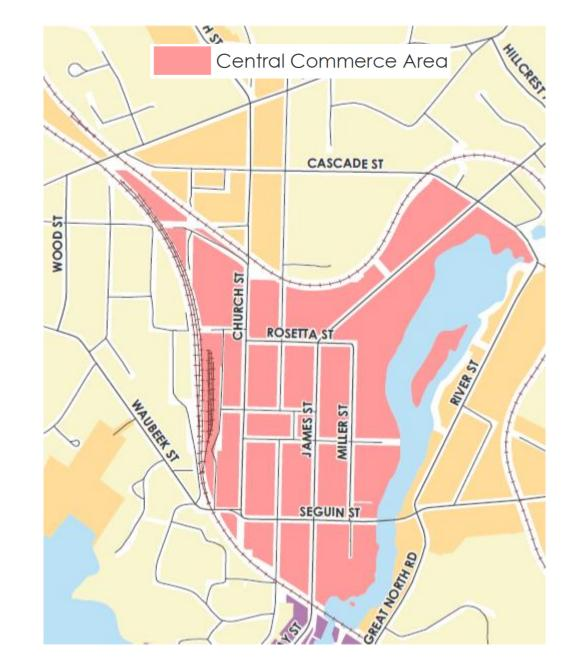
- Areas where there are existing jobs.
- Opportunity to introduce a range of other uses.
- Support living and working in close proximity for a more walkable neighbourhood.





Central Commerce Area

- Area identified as centre of Town that provides opportunities for a mix of:
 - Retail
 - Office
 - Government
 - Agency services
 - Residential
 - Public gathering spaces
- Supporting and encouraging local business.





Harbour Area

- Area of public and private lands and future investment opportunities.
- Potential for residential, accommodation and other tourist attraction type uses.
- This area of Town could see the most change over the next 20+ years through redevelopment.
- Ensuring continuous public access to the Harbour Area and trails system.







- Current OP has eight (8) broad Designations.
- Reduce the overall number of Designations to allow flexibility and encourage a greater mix of uses.
- Goal is to achieve long-term vision through updated and reorganized Land Use Designations.
- Provide the Town greater flexibility to help neighbourhoods evolve more naturally over time and guide decision-making.







Urban Residential Designations Recommendation:

- Reduce from 3 designations to 1 designation.
- Establish criteria to evaluate appropriateness of different densities.

Commercial/Mixed-Use Area Designations Recommendation:

- Reduction the number of designations.
- Encourage more mixed-use areas beyond Joseph Street.





Other Section Updates

Housing Strategy

 Encourage a greater diversity of housing types and options across broader areas of Town.

Economy

 Strengthening the year-round economy by leveraging tourism and promoting a diversity of jobs.

Municipal Infrastructure

Align the land use and development policies with infrastructure considerations.





Next Steps

- Discussion Paper 2 to be released for public comment.
- Comment period open until May 29, 2024 via an online form or in writing to the Town's OP email account – <u>officialplan@parrysound.ca</u>
- First draft of Official Plan expected to be released early summer.



